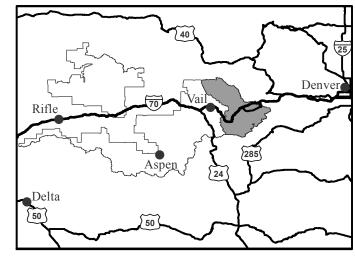


United States Department of Agriculture

Dillon Ranger District National Forest Use Map White River Motor Vehicle

VICINITY MAP



INFORMATION SOURCES

White River National Forest Supervisor's Office 900 Grand Avenue Glenwood Springs, CO 81601 Phone: (970) 945-2521

Dillon Ranger District 680 Blue River Parkway, PO Box 620 Silverthorne, CO 80498 Phone: (970) 468-5400

White River National Forest Website: www.fs.usda.gov/whiteriver

In case of emergency, Dial 911





Travel and recreate with minimum impact. Respect the environment and the rights of

Educate yourself plan and prepare before you

Allow for future use of the outdoors by leaving it better than you found it.

Discover the rewards of responsible recreation For more information on Tread Lightly!, go to www.treadlightly.org or call 1-800-966-9900.

The U.S. Department of Agriculture (USDA) prohibits discrimination in all its programs and activities on the basis of race, color, national origin, age, disability, and where applicable, sex, marital status, familial status, parental status, religion, sexual orientation, genetic information, political beliefs, reprisal, or because all or part of an individual's income is derived from any public assistance program. (Not all prohibited bases apply to all programs.) Persons with disabilities who require l alternative means for communication of program information (Braille, large print, audiotape, etc.) should contact USDA's TARGET Center at (202) 720-2600 (voice and TDD). To file a compliant of discrimination, write to USDA, Director, Office of Civil Rights, 1400 Independence Avenue, S.W., Washington, D.C. 20250-9410, or call (800) 795-3272 (voice) or (202)

720-6382 (TDD). USDA is an equal

opportunity provider and employer.

PURPOSE AND CONTENTS OF THIS MAP

The designations shown on this motor vehicle use map (MVUM) were made by the responsible official pursuant to 36 CFR 212.51: are effective as of the date on the front cover of this MVUM; and will remain in effect until

It is the responsibility of the user to acquire the current MVUM. This MVUM shows the National Forest System roads, National Forest System trails, and the areas on National Forest System lands in the White River National Forest that are designated for motor vehicle use pursuant to 36 CFR 212.51. This MVUM also identifies the vehicle classes allowed on each route and in each area; and any seasonal restrictions that apply on those routes and in those areas.

Designation of a road, trail, or area for motor vehicle use by a particular class of vehicle under 36 CFR 212.51 should not be interpreted as encouraging or inviting use or implying that the road, trail, or area is passable, actively maintained, or safe for travel. Motor vehicle designations include parking along designated routes and at facilities associated with designated routes when it is safe to do so and when not causing damage to National Forest System resources. Seasonal weather conditions and natural events may render designated roads and trails impassable for extended periods. Designated areas may contain dangerous or impassable terrain. Many designated roads and trails may be passable only by high-clearance vehicles or four-wheel-drive vehicles. Maintenance of designated roads and trails will depend on available resources, and many may receive little maintenance.

This motor vehicle use map identifies those roads, trails, and areas designated for the motor vehicle use under 36 CFR 212.51 for the purpose of enforcing the prohibition at 36 CFR 261.13. This is a limited purpose. The other public roads are shown for information and navigation purposes only and are not subject to designation under the Forest Service travel management regulation. These designations apply only to National Forest

System roads, National Forest System trails, and areas on National Forest System lands.

PROHIBITIONS

It is prohibited to possess or operate a motor vehicle on National Forest System lands on the White River National Forest other than in accordance with these designations (CFR 261.13)

Violators of 36 CFR 261.13 are subject to a fine of up to \$5,000, imprisonment for up to 6 months, or both (18 U.S.C. 3571(e)). This prohibition applies regardless of the presence or absence of signs.

snow uses, or other facilities and attractions on the White River National Forest. Obtain forest visitor information from the local national forest office. Designated roads, trails and areas may also be subject to temporary, emergency closures. As a visitor, you must comply with signs notifying you of such restrictions. A

national forest may issue an order to close a road, trail or

area on a temporary basis to protect the life, health, or safety of forest visitors or the natural or cultural resources

This map does not display nonmotorized uses, over-

closures are consistent with the Travel Management Rule

The designation "road or trail open to all motor vehicles" does not supersede State traffic law.

in these areas. Such a temporary and/or emergency

superceded by next year's MVUM.

Dispersed Camping (See Table) Interstate Highways, US, State

Roads Open to All Vehicles

Roads Open to Highway Legal Vehicles

----- Trails Open to Vehicles 50" or Less in Width

· · · · Trails Open to Motorcycles Only

Seasonal Designation (See Table)

Other Public Roads 70333 Short Route Identifier

▲ FS Campground ? Information Site

△ Peaks Forest or Unit Boundary National Forest System Lands Non-National Forest System Lands

within the National Forest Wilderness Areas

Political Boundary Township and Range Lines

Section Lines

Lakes and Rivers

----Interstate ————Highways, U.S., State

> does not have jurisdiction over and has not designated for motorized use. These symbols are part of the reference layers boundary.

Other Public Roads

Short Route Identifier:

This symbol is used for roads that are too short to show a symbol type on the map. The symbol contains the number of the road or trail. Users should refer to the corresponding number in the Short Route Table for designation information.

EXPLANATION OF LEGEND ITEMS

Roads Open to Highway Legal Vehicles Only: These roads are open only to motor vehicles licensed under State law for general operation on all public roads within the

Roads Open to All Vehicles: These roads are open to all motor vehicles, including smaller off-highway vehicles that may not be licensed for highway use (but not to oversize or overweight vehicles under State

Trails Open to Vehicles 50 inches or Less in Width: Trails open only to motor vehicles less than 50 inches in width at the widest point on the vehicle.

Trails Open to Motorcycles Only: These trails are open only to motorcycles. Sidecars are

not permitted. Seasonal Designation: This symbol, used in conjunction with one of the other

a specific distance of that route, solely for the purpose

activity is permitted. They may be on the left, right, or both

of dispersed camping. The dots indicate where this

Medical assistance may not be readily available. Cellular road or trail symbols, indicates that the road or trail is open telephones do not work in many areas of the White River only during certain portions of the year. Refer to Seasonal National Forest. Take adequate food, water, first-aid and Special Designation Table for further instructions. supplies, and other equipment appropriate for the conditions and expected weather.

Dispersed Camping: Dispersed Camping ALWAYS REMEMBER TO RESPECT PRIVATE This symbol is used along with a designated road or trail LAND! PROTECT YOUR PRIVILEGE. STAY ON DESIGNATED ROADS AND TRAILS AND IN to indicate limited cross-country motor vehicle use within

sides of the route. Refer to the Dispersed Camping Table for specifics. Other Public Roads and Trails:

As a motor vehicle operator on a National Forest System road, trail, or area you must comply with this map, as well as all Federal, State, and local laws and regulations. Compliance with these rules is your These symbols are used to show routes the Forest Service

DESIGNATED AREAS.

Forest for clarification.

BLANKET STATEMENTS FOR TRAVEL showing connections to towns and cities outside the forest MANAGEMENT

> Motor vehicles may be parked up to 30 feet from the edge of the road surface when it is safe to do so without causing damage to NFS resources or facilities, unless prohibited by state law, a traffic sign, or an order (36 CFR261.54).

OPERATOR

RESPONSIBILITIES

roads, National Forest System trails, and in areas on

know and follow all applicable traffic laws, you need to

users. The misuse of motor vehicles can lead to the

trail, or area. As a motor vehicle operator, you are also

subject to State traffic law, including State requirements

for licensing, registration, and operation of the vehicle in

Motor vehicle use, especially off-highway vehicle use,

involves inherent risks that may cause property damage,

serious injury, and possibly death to participants. Drive

cautiously and anticipate rough surfaces and features,

participation, you voluntarily assume full responsibility for

Much of the White River National Forest is remote.

Read and understand this map in its entirety. If you

have questions, please contact the White River National

these damages, risks, and dangers. Take care at all times

such as snow, mud, vegetation, and water crossings

to protect yourself and those under your responsibility.

common to remote driving conditions. By your

show concern for the environment as well as other forest

temporary or permanent closure of any designated road,

responsibility than operating that vehicle in a city or other

National Forest System lands carries a greater

developed setting. Not only must you

question.

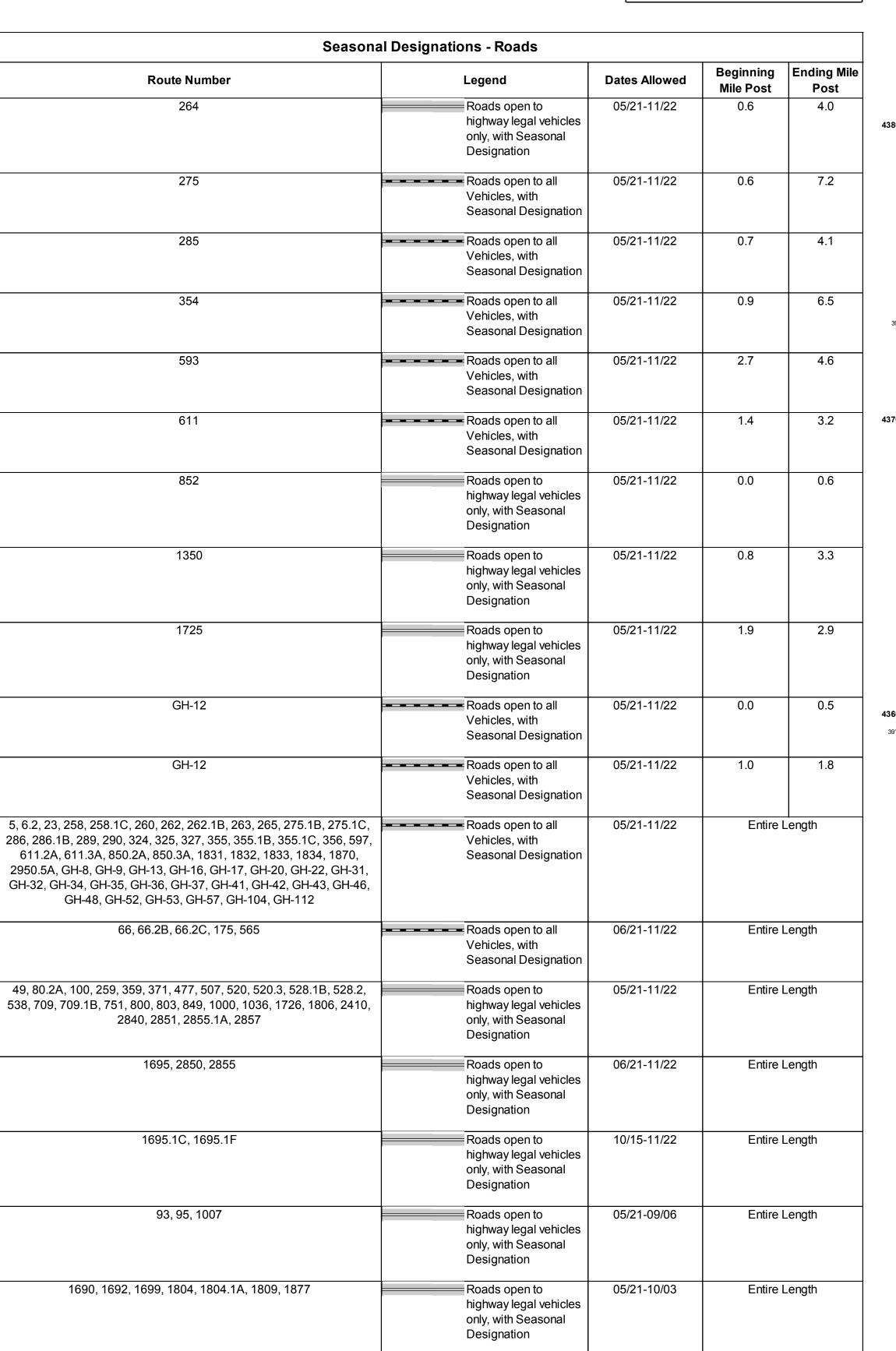
Dispersed Camping Table Motor vehicle use off of designated roads

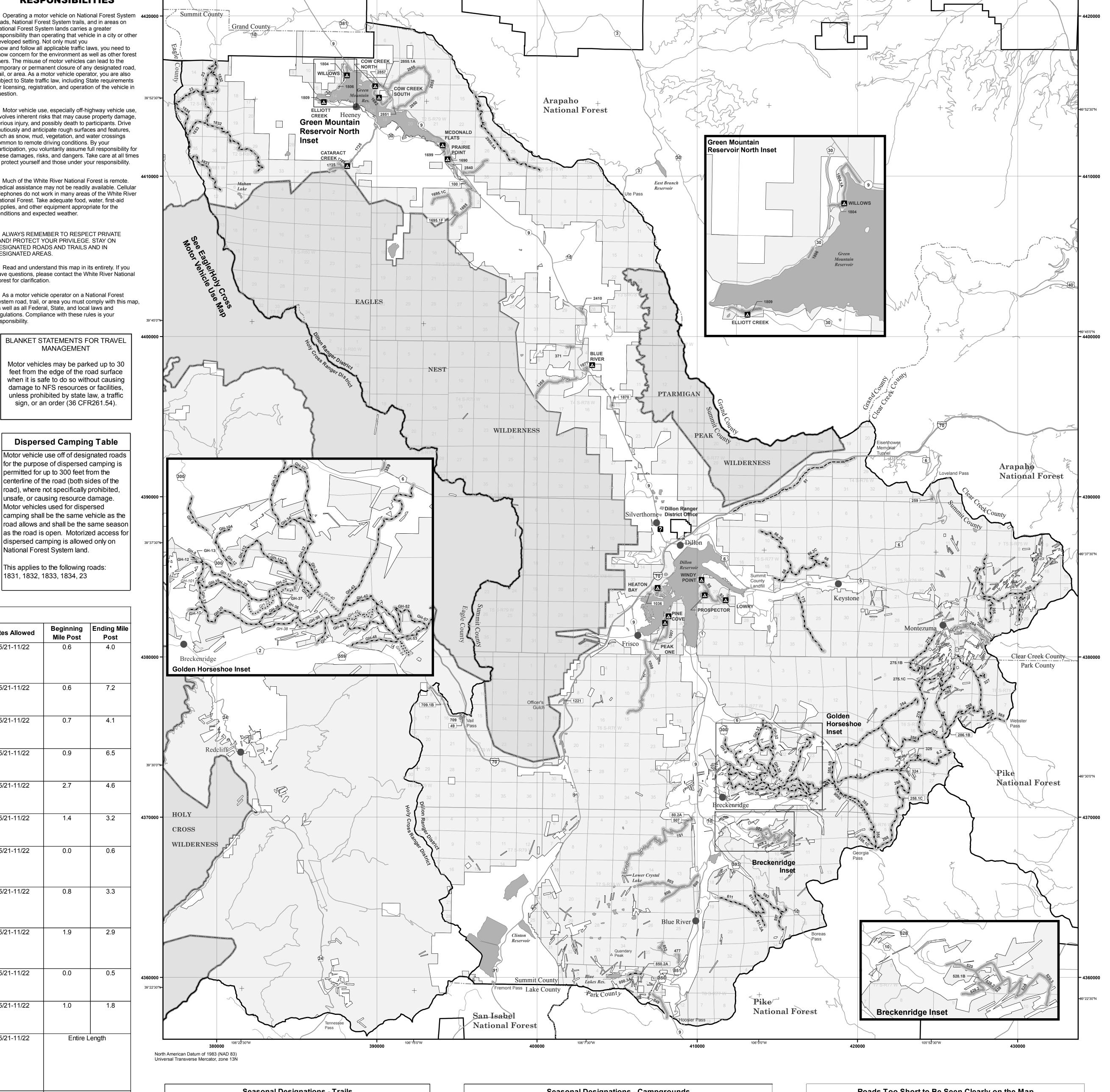
permitted for up to 300 feet from the centerline of the road (both sides of the road), where not specifically prohibited, unsafe, or causing resource damage. Motor vehicles used for dispersed camping shall be the same vehicle as the road allows and shall be the same season as the road is open. Motorized access for dispersed camping is allowed only on National Forest System land.

for the purpose of dispersed camping is

This applies to the following roads: 1831, 1832, 1833, 1834, 23

Travel Designations In Effect May 2012





| Seasonal Designations - Trails | | | | | | | |
|--|---|---------------|------------------------|--------------------|--|--|--|
| Route Number | Legend | Dates Allowed | Beginning Mile Post | Ending Mile Pos | | | |
| 51 | Trails open to vehicles 50" or less in width, with Seasonal Designation | 05/21-11/22 | Entire Length | | | | |
| 9088, GH-23, GH-38, GH-40, GH-47, GH-54, GH-101 | Trails open to motorcycles, with Seasonal Designation | 05/21-11/22 | Entire L | ength | | | |

| Seasonal Designations - Campgrounds | | | | | | | | |
|---|-----------------|--|------------------|------------------------|---------------------|--|--|--|
| Campground | Route Number | Legend | Dates Allowed | Beginning Mile Post | Ending Mile Post | | | |
| Lowry Peak One Pine Cove Prospector Windy Point | All | Roads open to highway legal vehicles only, with Seasonal Designation | 05/21-09/06 | Entire | Length | | | |
| Blue River Cataract Cow Creek North Cow Creek South Elliott Creek Heaton Bay McDonald Flats Prairie Point Willows | All | Roads open to highway legal vehicles only, with Seasonal Designation | 05/21-10/03 | Entire | Length | | | |

| Roads Too Short to Be Seen Clearly on the Map | | | | | |
|---|---|------------------|-----------|--|--|
| Route Number | Route Designation | Dates Allowed | Length in | | |
| 100 | Roads Open to Highway Legal Vehicles Only, Seasonal | 05/21-11/22 | 890 | | |
| 258.1C | Roads Open to All Vehicles, Seasonal | 05/21-11/22 | 445 | | |
| 259 | Roads Open to Highway Legal Vehicles Only, Seasonal | 05/21-11/22 | 645 | | |
| 2851 | Roads Open to Highway Legal Vehicles Only, Seasonal | 05/21-11/22 | 450 | | |
| 2857 | Roads Open to Highway Legal Vehicles Only, Seasonal | 05/21-11/22 | 220 | | |
| 286.1B | Roads Open to All Vehicles, Seasonal | 05/21-11/23 | 755 | | |
| 324 | Roads Open to All Vehicles, Seasonal | 05/21-11/22 | 1105 | | |
| 49 | Roads Open to Highway Legal Vehicles Only, Seasonal | 05/21-11/22 | 725 | | |
| 507 | Roads Open to Highway Legal Vehicles Only, Seasonal | 05/21-11/22 | 1720 | | |
| 709.1B | Roads Open to Highway Legal Vehicles Only, Seasonal | 05/21-11/21 | 420 | | |
| 80.2A | Roads Open to Highway Legal Vehicles Only, Seasonal | 05/21-11/22 | 1190 | | |
| 850.2A | Roads Open to All Vehicles, Seasonal | 05/21-11/22 | 1270 | | |
| 1036 | Roads Open to Highway Legal Vehicles Only, Seasonal | 05/21-11/22 | 655 | | |
| 1221 | Roads Open to Highway Legal Vehicles Only, Yearlong | 01/01-12/31 | 920 | | |
| 1695.1F | Roads Open to Highway Legal Vehicles Only, Seasonal | 10/15-11/22 | 1105 | | |
| 1870 | Roads Open to All Vehicles, Seasonal | 05/21-11/22 | 270 | | |

FS-873-0215